## Simcoe County Trails

# Orillia Millennium Trail

City of Orillia

Main Trail: 9.5 km Difficulty: Easy

Parking: Narrows Bridge, JB Tudhope Memorial Park, Couchiching Beach Park

Visualize a four-metre wide ribbon of pavement stretching from one end of the city to the other.

Imagine the enjoyment of being able to in-line skate, bicycle or walk from Wilson's

## Points of Interest

- 1. Uhthoff Trail Junction: at Wilson Point Road.
- 2. Couchiching Beach Park: This park features an aqua theatre, ball diamond, beach, outdoor rink, picnic shelter, playground, toilets, water fountain, and change rooms.

Point to the Narrows. Picture the pleasure

Beach Park to J.B Tudhope Memorial Park to

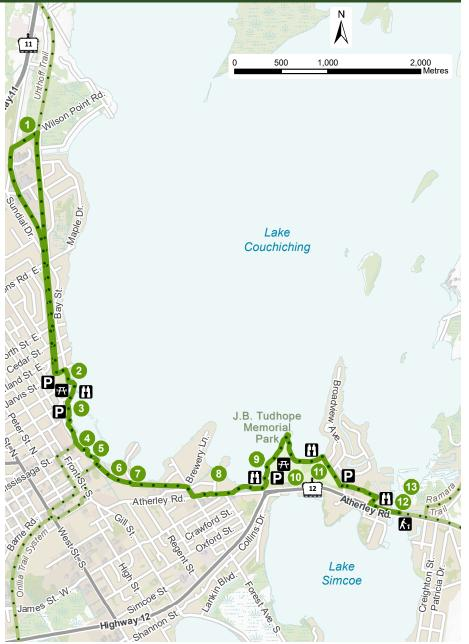
of a wheelchair user being able to travel independently and safely from Couchiching

watch a baseball game.

- 3. Centennial Park: Home to the Port of Orillia, Government Pier, barbeque, picnic tables, toilets and water fountain and boat launch.
- 4. Veterans' Memorial Park: Featuring picnic tables, pergola, skateboard park, and pier.
- 5. Hunter Boat Works: This old boat-building business was commissioned to build the Canadian Fairmile, a small wooden warship used for anti-submarine patrols.
- 6. Ribbons of Steel: refers to the building of the railroad.
- 7. Mnjkaning First Nation Reserve.
- 8. Stephen Leacock Museum and National Historic Site: This site was once the summer home of Stephen Leacock and is now reconstructed to serve as a boathouse and visitor's centre.
- 9. History of Ice Industry: Ice was cut from the lake and stored in insulated barns. It was later shipped by rail to the United States.
- 10. J.B Tudhope Memorial Park and Barnfield Point Recreation Centre: This park offers a beach, splash pads, a washroom and change rooms, a picnic area and ball diamonds.
- 11. Couchiching and Sturgeon Point Hotels: The latter; a stately 40-room, three-storey frame hotel opened on June 15, 1867. Later, the hotel complex was expanded to include a dance hall, shuffle board courts and bath houses.
- 12. Narrows Bridge: This swing bridge carried railway traffic but is now welded in the open position to allow boats to pass through the Narrows between Lake Simcoe on the right and Lake Couchiching on the left.
- 13. Mnjkaning Fishing Weirs: This fish fence became a meeting place for aboriginal people.

The following trail is owned and maintained by the City of Orillia. Please note that the trails are maintained periodically throughout the year, though fallen hazards and debris may appear due to weather.

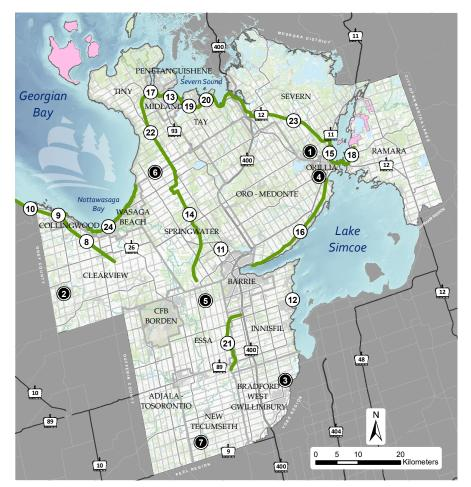
mobile experience at trails.simcoe.ca | 37



00

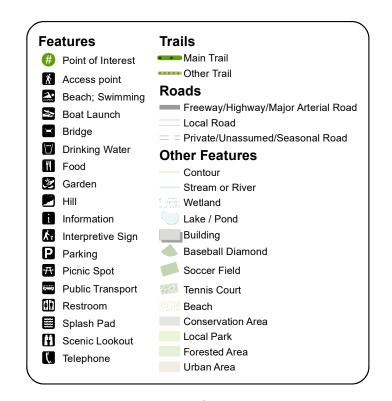
mobile experience at trails.simcoe.ca | 38

### Orillia Millennium Trail



#### **Disclaimer:**

The Simcoe County Trails guide book is intended as a navigation tool for trail users as they plan their journey. The County of Simcoe is working hard to ensure the accuracy of the trail information to the best of their knowledge. The County of Simcoe makes no warranties, either expressed or implied, and assumes no responsibility for the accuracy of the data presented on the map. The trail user assumes the entire responsibility and risk as to the use of any or all information presented on the map. It is suggested that other resources be consulted, such as the organizations listed on the back page or provincial tourism agencies' websites.



- Grant's Woods Loop Trail Page 7
  Nottawasaga Bluffs Loop Trail Page 9
  Scanlon Creek C.A. Loop Trail Page 11
  Scout Valley Loop Trail Page 13
  Tiffin Centre C.A. Loop Trail Page 15
  Tiny Marsh Loop Trail Page 17
  Tottenham C.A. Loop Trail Page 19
  Clearview-Collingwood Train Trail Page 23
  Collingwood Waterfront Trail Page 25
  Georgian Trail Page 27
  Hickling Trail Page 29
- 12 Innisfil Beach Park Trail Page 31
- (3) Midland Rotary Waterfront Trail Page 33
  (4) North Simcoe Rail Trail Page 35
  (5) Orillia Millennium Trail Page 37
  (6) Oro-Medonte Rail Trail Page 39
  (7) Penetanguishene Trail Page 49
  (8) Ramara Trail Page 43
  (9) Route Champlain Trail Page 45
  (20) Tay Shore Trail Page 47
  (21) Thornton-Cookstown Train Trail Page 49
  (22) Tiny Trail Page 51
  (23) Uhthof Page 53
  (24) Wasaga Beach Shore Lane Trail Page 55