Nottawasaga Bluffs Loop Trail

Township of Clearview

Main Trail: 3.5 km Difficulty: Moderate Parking: 8861 Sideroad 15 & 16 Nottawasaga, Glen Huron

This 400-acre conservation area offers a full day of exploration and adventure, with breathtaking vistas of the surrounding countryside and glimpses of the area's history.

See where pioneers once toiled to cut a living out of the wilderness. Timber and limestone proved to be big businesses for this area, resulting in the establishment of nearby communities like Singhampton and Glen Huron.

Connect with the Bruce Trail as it makes its way through the property or venture down one of its side trails to catch a variety of unique features. Hike the Simcoe County Trail and discover traces of an old stagecoach road and limestone kiln.

Signs of an original homestead are visible with rhubarb still thriving.



Points of Interest

- From the parking area, turn right in front of the lan Lang Memorial and follow the red arrows.
- Kilns: interpretive sign. Keep left to follow the Simcoe County Trail.
- Lichens: grow well on these old dead trees.
- After crossing the creek, climb up the path on the limestone shale.
- Go straight. (Betty Carter Trail, blue blazes and Bruce Trail, white blazes).
- Flora & Fauna: interpretive sign. Discover the official flower of Simcoe County.
- Turn left to go to the lookout.
- 8. Bruce Trail kiosk.
- Camp Site: Reserved for Bruce Trail hikers (no walk-ins allowed)
- 10. Turn left to go back to parking.

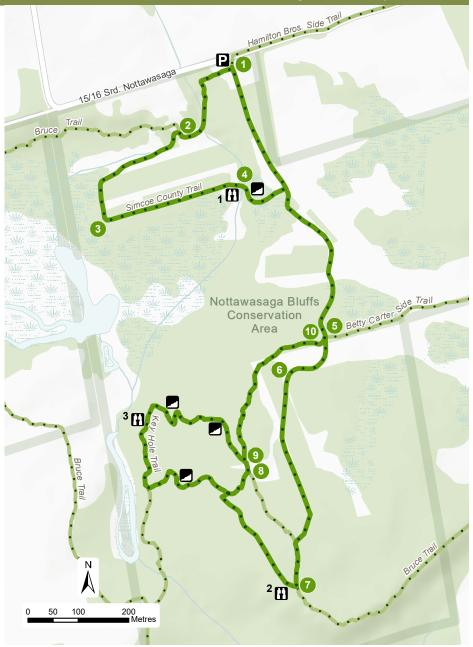
Note: The Nottawasaga Bluffs is a Natural Hazard Area. It contains fissures, crevices and cliffs, all of which are dangerous and may be hidden. Stay on the marked trail at all times.

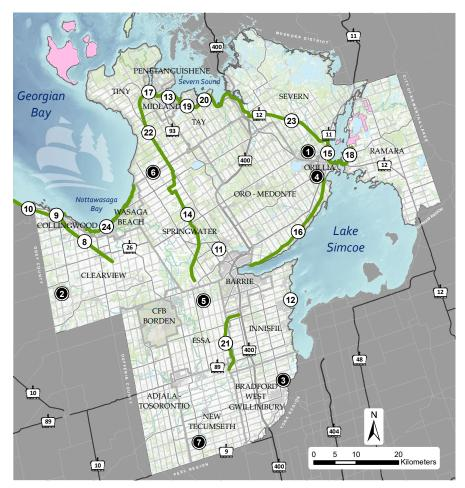


Vista Points

- Creek Crossing and Limestone Shale.
- Nottawasaga Bluff Lookout.
- Key Hole Side Trail: optional 500 m loop. Follow the blue blazes to the start.


The following trail is owned and maintained by the Nottawasaga Valley Conservation Authority. Please note that trails are maintained periodically throughout the year, though fallen hazards and debris may appear due to weather. For more information on the trail network or to view a map, please visit: nuca.on.ca/recreation/ConservationAreas/NottawasagaBluffs





Disclaimer:

The Simcoe County Trails guide book is intended as a navigation tool for trail users as they plan their journey. The County of Simcoe is working hard to ensure the accuracy of the trail information to the best of their knowledge. The County of Simcoe makes no warranties, either expressed or implied, and assumes no responsibility for the accuracy of the data presented on the map. The trail user assumes the entire responsibility and risk as to the use of any or all information presented on the map. It is suggested that other resources be consulted, such as the organizations listed on the back page or provincial tourism agencies' websites.



- Grant's Woods Loop Trail Page 7
- 2 Nottawasaga Bluffs Loop Trail Page 9
- 3 Scanlon Creek C.A. Loop Trail Page 11
- Scout Valley Loop Trail Page 13
- Tiffin Centre C.A. Loop Trail Page 15
- **17** Tiny Marsh Loop Trail Page 17
- **7** Tottenham C.A. Loop Trail Page 19
- 8 Clearview-Collingwood Train Trail Page 23
- 9 Collingwood Waterfront Trail Page 25
- 10 Georgian Trail Page 27
- 11 Hickling Trail Page 29
- (12) Innisfil Beach Park Trail Page 31

- (13) Midland Rotary Waterfront Trail Page 33
- 14 North Simcoe Rail Trail Page 35
- (15) Orillia Millennium Trail Page 37
- 16 Oro-Medonte Rail Trail Page 39
- 17 Penetanguishene Trail Page 41
- 18 Ramara Trail Page 43
- 19 Route Champlain Trail Page 45
- 20 Tay Shore Trail Page 47
- 21) Thornton-Cookstown Train Trail Page 49
- 22 Tiny Trail Page 51
- 23) Uhthof Page 53
- (24) Wasaga Beach Shore Lane Trail Page 55