Simcoe County Trails

North Simcoe Rail Trail

Township of Springwater Main Trail: 31.7 km Difficulty: Easy

Parking: Pinegrove Rd., Fort Willow, George Johnson Rd., Minesing Station Park, Hendrie

The North Simcoe Rail Trail follows the route of the North Simcoe Railway, which was built in 1878 and primarily served for the lumber business on Georgian Bay.

the Minesing Wetlands and the Mayer's Marsh, both excellent birding spots. The trail connects the Tiny Trail in the north, with the Ganaraska Hiking Trail in the south.

The trail now offers stunning views over

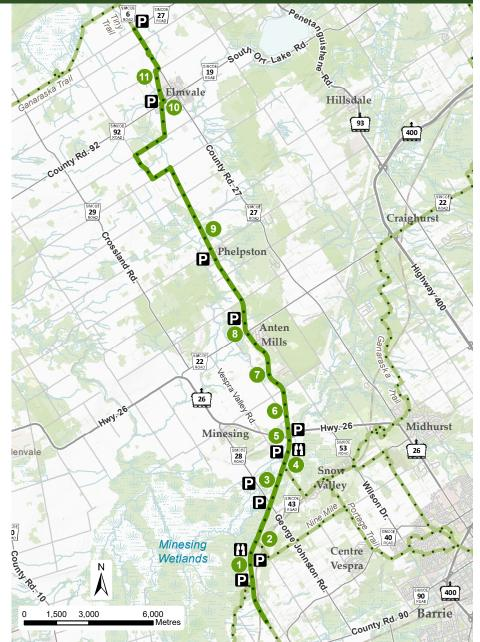
Points of Interest

- 1. Minesing Wetlands: Take a rest on one of the 4 benches and enjoy the view of Ontario's largest remaining wetlands. It is an internationally significant complex of swamps, marshes, bogs, and fens.
- 2. Fort Willow: Walk up and explore this historic site (part of Nine Mile Portage) where hundreds of tons of military supplies and trade goods were stored during the War of 1812.
- 3. Josephine: Ruins of an old rail town settlement.
- 4. Mayer's Marsh Viewing Platform: This small side trail follows the embankment of Willow Creek from the Harry Adams Bridge to Vespra Valley Road and is for pedestrian use only.
- 5. Minesing Station Park: This pavilion provides shelter and an excellent picnic spot as well as ample parking for snowmobile and horse trailers. The pavilion serves as a memorial to Paul Gleason, a founding member of the North Simcoe Rail Trail.
- 6. Dairy Farm: The Holstein Dairy Cattle.
- 7. Springwater Golf Course: Golf carts cross the trail. Please do not trespass onto the course.
- 8. Hendrie Station: This used to be the site of an old railway station and now provides storage for snowmobile groomers and parking.
- 9. Dense Hardwood Forest: The trail is particularly scenic as it passes through forest and swampland, making it an excellent bird-watching spot!
- Heritage Park, Elmvale: This park has a beautifully landscaped greenspace, an amphitheatre, parking, and washrooms. Explore the many quaint stores, tearooms and restaurants, a hardware store, gas stations and a grocery store in downtown Elmvale.
- 11. Flos Road 10: Detour east, then north on Cty. Rd. 27 to Cty. Rd. 6 where you will pick up the trail again for another 2 concessions to the Tiny/Flos Townline.

Note: Horses are allowed on NSRT from May 15- Nov. 15, but must walk beside trail. In Mayer's Marsh, walk in centre to protect turtle nests.

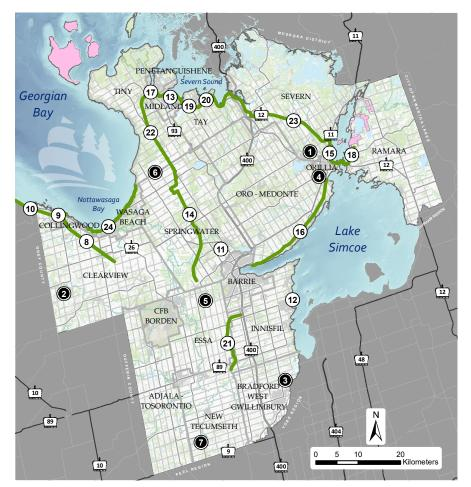
The following trail is owned and maintained by the Township of Springwater. Please note that trails are maintained periodically throughout the year, though fallen hazards and debris may appear due to weather.

mobile experience at trails.simcoe.ca | 35



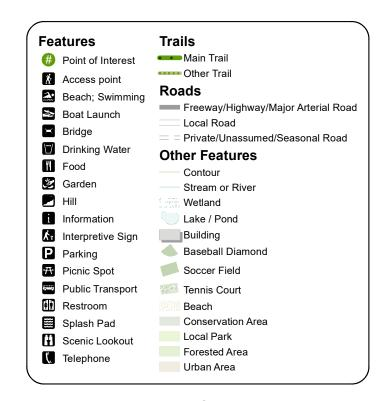
mobile experience at trails.simcoe.ca | 36

North Simcoe Rail Trail



Disclaimer:

The Simcoe County Trails guide book is intended as a navigation tool for trail users as they plan their journey. The County of Simcoe is working hard to ensure the accuracy of the trail information to the best of their knowledge. The County of Simcoe makes no warranties, either expressed or implied, and assumes no responsibility for the accuracy of the data presented on the map. The trail user assumes the entire responsibility and risk as to the use of any or all information presented on the map. It is suggested that other resources be consulted, such as the organizations listed on the back page or provincial tourism agencies' websites.



- Grant's Woods Loop Trail Page 7
 Nottawasaga Bluffs Loop Trail Page 9
 Scanlon Creek C.A. Loop Trail Page 11
 Scout Valley Loop Trail Page 13
 Tiffin Centre C.A. Loop Trail Page 15
 Tiny Marsh Loop Trail Page 17
 Tottenham C.A. Loop Trail Page 19
 Clearview-Collingwood Train Trail Page 23
 Collingwood Waterfront Trail Page 25
 Georgian Trail Page 27
 Hickling Trail Page 29
- 12 Innisfil Beach Park Trail Page 31
- (3) Midland Rotary Waterfront Trail Page 33
 (4) North Simcoe Rail Trail Page 35
 (5) Orillia Millennium Trail Page 37
 (6) Oro-Medonte Rail Trail Page 39
 (7) Penetanguishene Trail Page 49
 (8) Ramara Trail Page 43
 (9) Route Champlain Trail Page 45
 (20) Tay Shore Trail Page 47
 (21) Thornton-Cookstown Train Trail Page 49
 (22) Tiny Trail Page 51
 (23) Uhthof Page 53
 (24) Wasaga Beach Shore Lane Trail Page 55