### **Simcoe County Trails**

# **Collingwood Waterfront Trail** Town of Collingwood

Main Trail: 4.3 km Difficulty: Easy

Parking: Station Museum, Sunset Point Park, Harbourview Park, Whites Bay Park

Historically, the waterfront has been a focal point for the shipbuilding industry. Today, a series of interconnected waterfront trails offer a fascinating walk displaying the history of Collingwood through wetlands, parks and an arboretum (part of the Heather

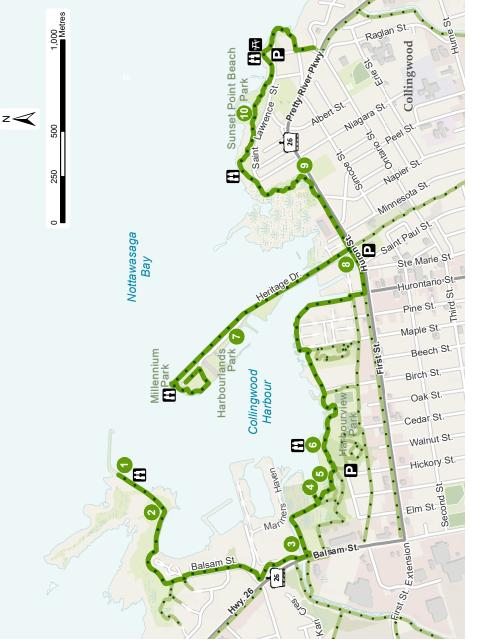
Pathway). Enjoy the views over Georgian Bay and of the Blue Mountains on the other side. The waterfront trails are connected to a myriad of other trails and bike routes in the Town of Collingwood and with the Georgian Trail to Meaford.

### Points of Interest

- Hen & Chickens Boardwalk: Built with community labour, this enables people to walk across the large boulders at the harbour entrance.
- End of Hen & Chickens Boardwalk: This area had been exposed as the water level has 2. dropped over the past few years.
- Boardwalk Trail: The trail runs alongside Black Ash Creek on its way to the harbour. 3. Black Ash Creek can be followed by using the Black Ash Creek Trail.
- 4. Check out the gazebo that extends over the wetland and provides an excellent view of Collingwood Harbour.
- 5. The main boardwalk winds through trees ending at Harbourview Park, a beautiful arboretum and the Collingwood Labyrinth.
- There is a short path to a small beach. Swans may be visible from this location. 6.
- Over a 35-year period that started in 1850, Reg Watts built a single steel hull pleasure 7. craft inside the Watts Boat House. The boat was named after Reg's father, F.C Watts.
- 8. The Heritage Trail leads to the Collingwood Terminals and Millennium Park, and passes through the marina, launching ramp and yacht club.
- 9. Sunset Point Trail: This leaves the main road as it winds its way through trees along the edge of the waterfront lands.
- 10. Inukshuk: This location includes a picnic area and stony beach. A beautiful waterfront featuring: canteen, washrooms, watersport access, and Enviropark.

The following trail is owned and maintained by the Town of Collingwood. Please note that the trails are maintained periodically throughout the year, though fallen hazards and debris may appear due to weather.

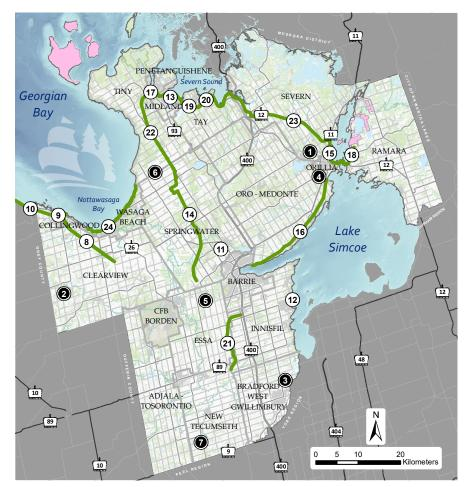
mobile experience at trails.simcoe.ca | 25



mobile experience at trails.simcoe.ca | 26

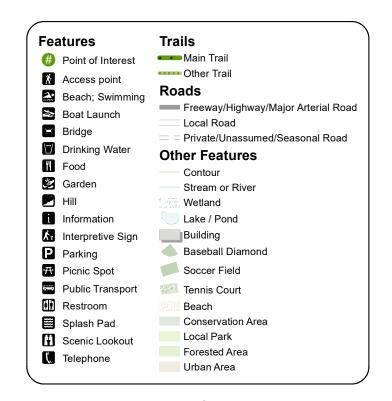
## it he no

### **Collingwood Waterfront Trail**



#### Disclaimer:

The Simcoe County Trails guide book is intended as a navigation tool for trail users as they plan their journey. The County of Simcoe is working hard to ensure the accuracy of the trail information to the best of their knowledge. The County of Simcoe makes no warranties, either expressed or implied, and assumes no responsibility for the accuracy of the data presented on the map. The trail user assumes the entire responsibility and risk as to the use of any or all information presented on the map. It is suggested that other resources be consulted, such as the organizations listed on the back page or provincial tourism agencies' websites.



- Grant's Woods Loop Trail Page 7
  Nottawasaga Bluffs Loop Trail Page 9
  Scanlon Creek C.A. Loop Trail Page 11
  Scout Valley Loop Trail Page 13
  Tiffin Centre C.A. Loop Trail Page 15
  Tiny Marsh Loop Trail Page 17
  Tottenham C.A. Loop Trail Page 19
  Clearview-Collingwood Train Trail Page 23
  Collingwood Waterfront Trail Page 25
  Georgian Trail Page 27
  Hickling Trail Page 29
- 12 Innisfil Beach Park Trail Page 31
- (3) Midland Rotary Waterfront Trail Page 33
  (4) North Simcoe Rail Trail Page 35
  (5) Orillia Millennium Trail Page 37
  (6) Oro-Medonte Rail Trail Page 39
  (7) Penetanguishene Trail Page 49
  (8) Ramara Trail Page 43
  (9) Route Champlain Trail Page 45
  (20) Tay Shore Trail Page 47
  (21) Thornton-Cookstown Train Trail Page 49
  (22) Tiny Trail Page 51
  (23) Uhthof Page 53
  (24) Wasaga Beach Shore Lane Trail Page 55